Appendix F: Stormwater Pond Retrofit Projects

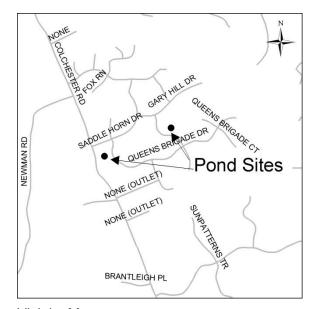
Colchester Hunt Ponds

Facility Location: Colchester Hunt Subdivision

Type of Facility: Dry ponds.
Ownership: Public
Year Built: 1978

Tax Map Number: West: 0761 08 F; East: 0761 08 B County Facility ID: West: 0123DP; East: 0019DP

Project ID: PH9130



Vicinity Map.



West pond



Pond Overview.



East pond

Drainage Area: 10 acres to east pond, 44 acres to west pond

Type of Control: Water quantity control.

Retrofit Possibilities: Modify outlet structures to provide water quality control.

Regrading and wetland plantings to enhance pollutant removal.

Benefit: Provide water quality control for uncontrolled areas.

Estimated Cost: \$140,000.

Innisvale Pond

Facility Location: West of Innisvale Road

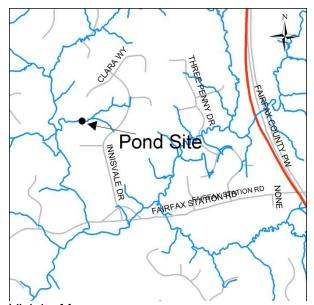
Type of Facility: Wet pond.

Ownership: Fairfax County Park Authority.

Year Built: Unknown. Tax Map Number: 0761 10 G2

County Facility ID:

Project ID: PH9131



Vicinity Map.



Pond view - looking downstream

Drainage Area: 38 acres.

Type of Control: Wet pond with no apparent outlet structure.

Retrofit Possibilities: Coordinate with FCPA to repair dam – remove trees – provide

outlet structure.

Provide constructed wetland.

Benefit: Prevent dam failure.

Increase pollutant removal efficiency.

Estimated Cost: \$190,000.



Pond Overview.



Dam Breach

Braddock Road Pond

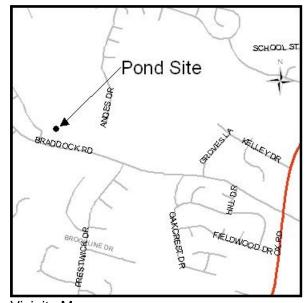
Facility Location: Braddock Road Near Groves Lane.

Type of Facility: Dry pond.
Ownership: Public (VDOT)

Year Built:

Tax Map Number: N/A. County Facility ID: N/A.

Project ID: PH9170 (EF-SP-1)



Vicinity Map



Pond basin from dam

Drainage Area: 10 acres.

Type of Control: BMP and water quantity control with riser.

Retrofit Possibilities: Coordinate with VDOT to provide manufactured BMPs to treat runoff entering the pond and to ensure the pond is maintained. There is no

space to enlarge or retrofit this pond.

Benefit: Pond will function as designed and reduce peak flows.

Estimated Cost: \$70,000.



Pond Overview



Pond riser

Brentwood Ponds

Facility Location: West Pond: East of Piney Branch Road; East Pond: East of

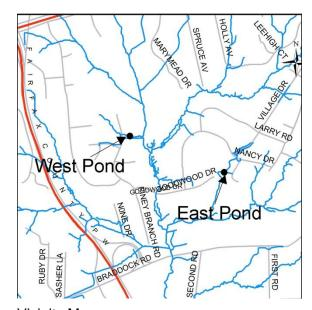
Goodwood Drive

Type of Facility: West pond: Dry; East Pond: Wet pond. Ownership: West pond: Public; East Pond: FCPA

Year Built: Unknown.

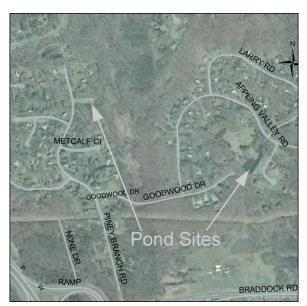
Tax Map Number: West: 0563 09 F; East:: 0563 06 V County Facility ID: West: 0150DP; East: Unknown

Project ID: PH9180



Vicinity Map.





Pond Overview.



West pond – looking downstream East pond – from dam looking upstream

Drainage Area: West pond: 21 acres; East pond: 24 acres.

Type of Control: West pond: pipe-no riser; East pond- no control structure.

Retrofit Possibilities: West pond: provide riser and regrade for water quality control –

add wetland plantings.

East pond: Coordinate with FCPA to remove dam vegetation, add wetland plantings and sediment forebay to enhance

pollutant removal efficiency

Benefit: Increase pollutant removal efficiency.

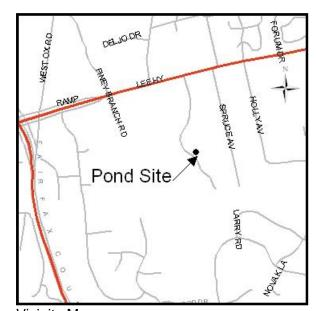
Estimated Cost: \$140,000.

Marymead Pond

Facility Location: 4805 Marymead Dr.

Type of Facility: Dry pond.
Ownership: Public.
Year Built: 1984.
Tax Map Number: 0563-11-E.
County Facility ID: 0268DP.

Project ID: PH9190 (PB-SP-3)



Vicinity Map.



Pond Overall.



Pond Overview.



Eroding stream channel to pond.

Drainage Area: 60 acres.

Type of Control: Quantity control with no structure.

Retrofit Possibilities: Add water quantity control – 1-year extended drawdown. Increase

surface area of pond. Increase vegetated buffer around pond and along

stream channel.

Benefit: Add pollutant removal to pond, increase pollutant filtering through buffers.

Estimated Cost: \$560,000.

Merrifield Gardens Pond

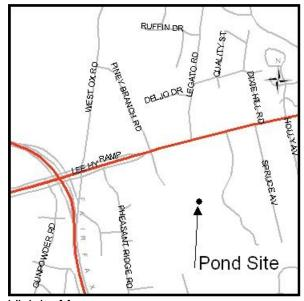
Facility Location: Route 29, on the back of the Merrifield Gardens property.

Type of Facility: Wet pond.
Ownership: Private.
Year Built: 1987.

Tax Map Number: 0563-01-0013.

County Facility ID: N/A.

Project ID: PH9191 (PB-SP-4)



Vicinity Map.



Looking at pond and dam.



Pond Overview.



Looking from dam, note trucks on pond edge.

Drainage Area: 48 acres – 33 acres controlled.

Type of Control: BMP and water quantity control with riser.

Retrofit Possibilities: Increase and vegetate buffer around pond and inflow channel.

Install filtering device for oil/fuel/sediments draining to pond.

Add wetland plantings to pond.

Benefit: Increase pollutant removal efficiency of facility, remove oil and

other urban pollutants before entering pond.

Estimated Cost: \$70,000.

FCPA-Piney Branch Park Pond

Facility Location: Piney Branch Stream Valley Park (Route 29 & Pheasant Ridge Rd).

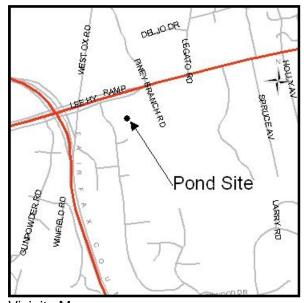
Type of Facility: Dry pond.
Ownership: Public (VDOT)

Year Built:

Tax Map Number: 0563-01-0012.

County Facility ID: N/A.

Project ID: PH9192 (PB-SP-2)



Vicinity Map.



Pond and riser structure.

Benefit:



Pond Overview.



Pond basin.

Drainage Area: 64 acres – can be regraded to capture additional 22 acres.

Type of Control: BMP and water quantity control with riser.

Retrofit Possibilities: Coordinate with FCPA and VDOT to pursue project. Install

sediment forebay at inflow point. Convert to stormwater wetland

system. Install micropool at riser structure. VDOT should provide the appropriate maintenance to prevent clogging. Increase pollutant removal efficiency of facility by 15%.

Estimated Cost: \$720,000.

Sports Authority Pond

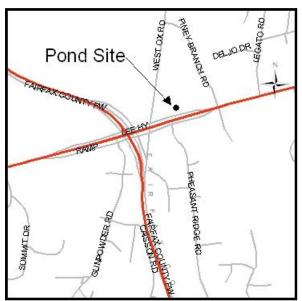
Facility Location: South side of Sports Authority in the Costco Plaza.

Type of Facility: Wet pond.
Ownership: Private.
Year Built: 1991.

Tax Map Number: 0563-01-0005-D.

County Facility ID: N/A.

Project ID: PH9193 (PB-SP-6)



Vicinity Map.



Pond basin from dam.



Pond Overview.



Location of water level control structure.

Drainage Area: 38 acres.

Type of Control: Quantity control with riser, BMP in pond.

Retrofit Possibilities: Pretreatment of parking lot runoff – 2 manufactured BMPs. Benefit: Remove oil and other urban pollutants before entering pond.

Estimated Cost: \$120,000.

Piney Branch Road Extension Pond

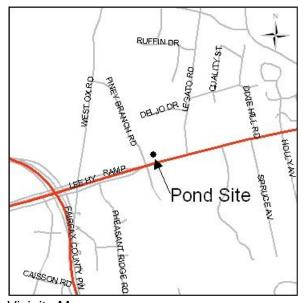
Facility Location: Piney Branch Road & Route 29.

Type of Facility: Dry pond.
Ownership: Private.
Year Built: 1991.

Tax Map Number: 0561-16-B2.

County Facility ID: N/A.

Project ID: PH9194 (PB-SP-5)



Vicinity Map.



Pond Riser.



Pond Overview.



Looking at pond from Riser.

Drainage Area: 23 acres.

Type of Control: BMP and water quantity control with riser.

Retrofit Possibilities: Pretreatment of road and parking lot runoff – 2 manufactured

BMPs.

Benefit: Remove oil and other urban pollutants before entering pond.

Estimated Cost: \$120,000.

Costco East Pond

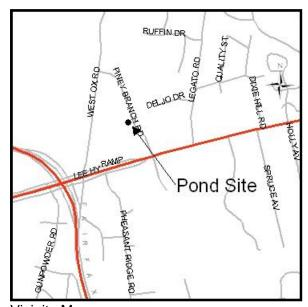
Facility Location: East of Costco in the Costco Plaza.

Type of Facility: Dry pond. Ownership: Private. Year Built: 1991.

Tax Map Number: 0561-01-0005-C.

County Facility ID: N/A.

Project ID: PH9195 (PB-SP-1)



Vicinity Map.



Pond basin.



Pond Overview.



Pond from parking lot.

Drainage Area: 7 acres.

Type of Control: BMP and water quantity control with riser.

Retrofit Possibilities: Pretreatment of parking lot runoff – 2 manufactured BMPs .

Benefit: Remove oil and other urban pollutants before entering pond.

Estimated Cost: \$120,000.

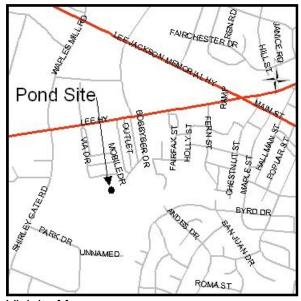
Waples Mobile Home Park Pond

Facility Location: Waples Mobile Home Park, on Via Drive.

Type of Facility: Dry pond. Ownership: Private. Year Built: 1993.

Tax Map Number: 0562-01-0046. County Facility ID: WP0047.

Project ID: PHP9196 (UP-SP-1)



Vicinity Map.



Riser basin (recently maintained).



Pond Overview.



Pond from riser structure.

Drainage Area: 62 acres.

Type of Control: BMP and water quantity control with riser.

Retrofit Possibilities: Install sediment forebay. Provide 1-year extended detention.

Install micropool at riser.

Convert to stormwater wetland system.

Benefit: Increase pollutant removal efficiency of facility by 15%.

Estimated Cost: \$930,000.